# Kansas Fishing Atlas

2024 Public Fishing Access

Includes *Walk-in Fishing Access (WIFA)* 

> Get our mobile app GoOutdoorsKS



# WIFA Area Rules

Walk-in Fishing Access (WIFA), formerly F.I.S.H., sites are leased from private landowners and are typically open to public fishing from March 1 – Oct. 31, though some properties are open year-round. The WIFA program provides anglers increased opportunities to enjoy fishing on the state's streams and small impoundments, all that is required is a state fishing license. Funding for the program is provided through fishing license revenues and Sport Fish Restoration Funds. Please observe all rules and regulations, and remember that common sense and ethical behavior will influence the future of the program.

The following guidelines help maintain a good relationship between landowners and anglers:

1. Look for the WIFA signs (pictured below) before entering the property. Sites may have been withdrawn from the program. If you do not see signs, do not enter.

2. Obey lease boundaries. Stay within 50 feet of the stream or impoundment shoreline. If the WIFA property is a stream, fish only on the side of the stream that is posted as an access site. Do not walk or fish on adjacent property.

3. Respect the rights of landowners, as well as others using the area. Treat the land as if it were your own.

4. Take all trash with you when you leave. If someone before you has irresponsibly left trash, please take a moment and pick it up, too.

5. Do not open gates or enter properties with vehicles unless authorized. Park along the road or in designated parking areas. Leave field-access, drives, and rural roads open so that landowners moving large implements may pass. 6. Avoid stretching fences when crossing them, and use fence stiles where available.

7. Do not attempt to contact cooperating landowners to ask about fishing other portions of their land.

Regulations governing WIFA area use:

• Impounded WIFA waters have a **creel limit of two channel catfish, a creel limit of two largemouth bass, and an 18-inch minimum length limit on largemouth bass**. Otherwise, all Kansas fishing regulations and statewide creel limits apply. It's especially important for anglers using the sites to respect and follow the rules that apply on WIFA properties. You do not need to contact the landowner for permission on WIFA waters.

• Seining is prohibited on all WIFA waters, and trotlines and setlines are prohibited on impoundments under 1,201 acres in size (KAR 115-8-6); No swimming (KAR 115-8-8); Camping by posted notice only (KAR 115-8-9); No pets, except on a leash (KAR 115-8-10); No horseback riding (KAR 115-8-11); No stocking or release of wildlife, including the dumping of live bait (KAR 115-8-12); Vehicles shall be operated only as authorized (KAR 115-8-13); No fireworks (KAR 115-8-14); No unauthorized fires (115-8-15); No target practice (KAR 115-8-1); No littering (KAR 115-8-18); No cereal malt beverages or alcoholic liquor (KAR 115-8-19); Destructive acts such as digging or destroying signs or vegetation is prohibited (KAR 115-8-20).

• All Kansas boating laws are in effect on WIFA waters.

Due to unforeseen conditions and/or renovations, some properties may be dry, lower than normal or flooded. Water quality and vegetation may vary among properties.



Look for these signs before accessing a WIFA area.

# Using the Fishing Atlas

The maps in this atlas show a variety of public fishing areas, as well as public lands across Kansas. WIFA areas are privately-owned ponds or streams the Kansas Department of Wildlife and Parks (KDWP) has leased and opened to public fishing. Each map also shows all federal reservoirs, state fishing lakes, river access sites, and community lakes. To find fishing areas near you, consult the legend below and then locate the corresponding access locations indicated on the maps.

The maps on the following page show which counties have federal, state, or community fishing opportunities, as well as those with WIFA sites.

Community lakes are impoundments

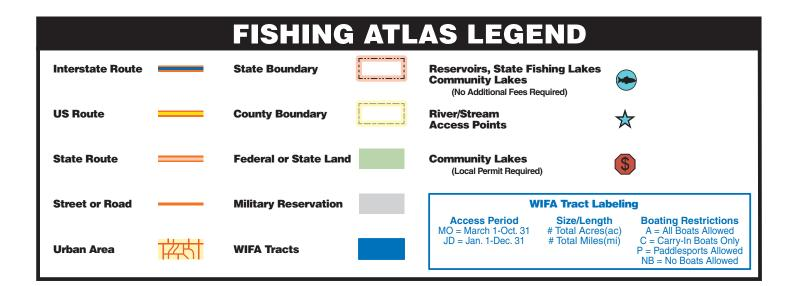
owned by a city or county government. Community lakes that are managed for public fishing through the department's Community Fisheries Assistance Program (CFAP) and state fishing lakes are labeled with the impoundment name and marked by the blue fish symbol. There are no additional fees to fish at state fishing lakes or community lakes in the CFAP program. Community lakes not in the CFAP program are also labeled with the impoundment name and are marked by a red octagon symbol as local governments managing these lakes may require a permit and/or additional fees for fishing access.

Most WIFA areas are open to fishing from March 1 to Oct. 31, but some are

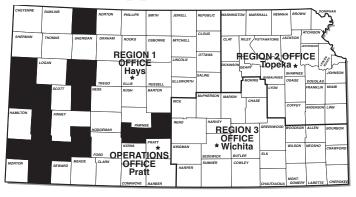
open year-round, see legend. Accessing the WIFA properties prior to or after the indicated access period is prohibited.

Maps are at a scale of 1:277,500 (1 inch represents 4.38 miles) and were compiled according to conventional cartographic standards using the most reliable information available. KDWP does not guarantee freedom from errors or inaccuracies and disclaims any legal responsibility or liability for interpretations made from these maps, or decisions based thereon.

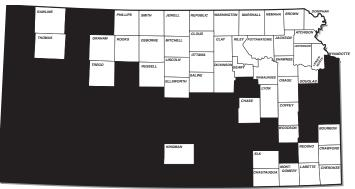
This atlas is a continual work in progress and any comments, suggestions, or corrections are welcomed. Any such comments may be submitted to kdwp.info@ks.gov.



# Counties With Public Fishing Opportunities



# Counties with WIFA Areas



# **Fishing Reports and Newsletters**

# **Fishing Reports**

Fishing reports are available on ksoutdoors.com and provide information regarding seasonal fishing trends on your favorite lakes and reservoirs. On ksoutdoors.com, anglers can also access Google Earth files showing the locations of fish attractors.


### View at: ksoutdoors.com/Fishing/Fishing-Reports

## **Fishing Forecast**

The 2024 Kansas Fishing Forecast highlights Kansas' top fishing spots. Download an electronic copy from ksoutdoors.com, or grab a printed copy from most license vendors. Anglers can also view the forecast in the 2024 Spring issue of Kansas Wildlife & Parks Magazine, which can be purchased by calling (620) 672-0756.

### Download at: ksoutdoors.com/Fishing/Fishing-Forecast







# **Become a Certified Angler Instructor**

Instructor #

as met the requirements to serve as a certified Volunteer Kansas

Angler Education Instructor as of

THAN

A SPORT

Kansas Department of Wildlife and Parks

KANSAS ANGLER

EDUCATION INSTRUCTOR

Robert Smith

DOB: 01/26/74

Name:

123654

If you have a passion for the outdoors and enjoy sharing your knowledge with others, this program is for you. The Angler Education Program is designed to recruit individuals who have a passion for fishing and want to share it with others. The Kansas Department of Wildlife and Parks (KDWP) has partnered with Fishing's Future, a not-for-profit group with a mission to reconnect kids with nature, strengthen family bonds, and instill a responsibility for stewardship of our natural resources.

Department of Wildlife and Parks

512 SE 25th Ave. Pratt, KS 67124 Phone: (620) 672-5911 Fax: 620-672-2972

Similar to KDWP's Hunter Education Program, Angler Education will certify volunteer instructors to teach everything from class design and working with children, to environmental stewardship, knot tying, fish identification, and casting.

Certified instructors may work alone or with other instructors to teach general fishing information, specific fishing techniques, or just take families fishing.

Visit fishingsfuture.org for details.

# Reservoirs, State Fishing Lakes & Other Waters

#### **REGION 1 (WEST)**

Barber SFL (55 F10), 77 acres, Upper End Periodically Dry Cedar Bluff Reservoir (28 B11), 6,869 acres, AIS Alert Clark SFL (52 D11), 300 acres Concannon SFL (39 C3), 50 acres Ford SFL (40 G9), 45 acres Glen Elder Reservoir (6 J12), 12,586 acres, AIS Alert Goodman SFL (28 H10), 40 acres, Periodically Dry Hodgeman SFL & WA (40 C10), 87 acres, Periodically Dry Jewell SFL (7 G1), 57 acres Kanopolis Reservoir (31 D3), 3,550 acres, AIS Alert Keith Sebelius (Norton) Reservoir (4 E9), 2,300 acres Kiowa SFL (41 J3; 53 A3), 21 acres Kirwin Reservoir (5 H4), 5,000 acres Logan SFL (14 I9), 60 acres, Periodically Dry Lovewell Reservoir (7 D2), 2,986 acres Meade SFL (51 H4), 80 acres Ottawa SFL (20 F7), 138 acres, Pratt - Centennial Pond / Kid's Fishing Pond (42 J9), 4 acres Rooks SFL (17 B3), 67 acres, Periodically Dry Saline SFL (19 J6), 38 acres, Periodically Dry Sandsage Bison Reserve Pond (38 E12), 5 acres, Periodically Dry Scott SFL (26 C12), 115 acres Sheridan SFL (15 B6), 67 acres St. Francis Sand Pits, 5 acres Webster Reservoir (17 B1), 3,780 acres Wilson Reservoir (18 I10), 9,040 acres, AIS Alert

#### **REGION 2 (NORTHEAST)**

Atchison SFL (11 G5), 66 acres Brown SFL (11 D3), 62 acres Browning Oxbow (12 D8), 100 acres, AIS Alert Clinton Reservoir (23 I4), 7,000 acres, AIS Alert Clinton State Park - Lake Henry & Picnic Pnds (23 H4), 3.5 acres Douglas SFL (23 J6), 180 acres Fort Leavenworth - Merritt Lake (24 B8), 5 acres Fort Leavenworth - Smith Lake (24 B8), 5 acres Geary SFL (21 I2), 97 acres AIS Alert Hillsdale Reservoir (36 B8), 4,580 acres, AIS Alert Jeffery EC Lakes (22 C9), 125/450 acres, AIS Alert, Limited Access John Redmond Reservoir (34 J12), 9,400 acres, AIS Alert La Cygne Reservoir (36 G11), 2,600 acres Leavenworth SFL (23 E6), 160 acres Lyon SFL (34 E10), 135 acres, AIS Alert Marais des Cygnes Wildlife Area (36 I10), 1,967 acres Melvern Reservoir (34 F12; 35 E1), 7,000 acres, AIS Alert Melvern River Pond (35 E1), 90 acres, AIS Alert Miami SFL (36 F10), 101 acres Middle Creek SFL (36 E11), 280 acres Milford Reservoir (21 E1), 16,020 acres, AIS Alert Milford Hatchery Supply Pond (21 G1), 100 acres Milford State Park Pond (21 F1), 2 acres

Nebo SFL (11 J1), 38 acres Nemaha SFL (10 E9), 18 acres Osage SFL (35 A1), 140 acres **AIS Alert** Perry Reservoir (23 E3), 11,600 acres, **AIS Alert** Pomona Reservoir (35 C2), 4,000 acres, **AIS Alert** Pottawatomie SFL #1 (9 J6), 24 acres Pottawatomie SFL #2 (21 D5), 75 acres Shawnee SFL (22 D12), 135 acres Tuttle Creek Reservoir (21 C4), 15,800 acres **AIS Alert** Washington SFL (8 C11), 65 acres

#### **REGION 3 (SOUTHEAST)**

Big Hill Reservoir (59 E4), 1,240 acres Big Hill WA North Lake (59 E4), 14 acres Big Hill WA South Lake (59 E4), 5 acres Black Kettle SFL (32 J8), 8 acres Bourbon SFL (48 F7), 103 acres Butler SFL (57 A4), 124 acres Chase SFL (33 H4), 109 acres, AIS Alert Cheney Reservoir (43 H5), 9,550 acres, AIS Alert Council Grove Reservoir (33 C5), 3,280 acres, AIS Alert Cowley SFL (57 I3), 84 acres Crawford SFL (48 I10), 150 acres El Dorado Reservoir (45 F3), 8,000 acres, AIS Alert Elk City Reservoir (59 F1), 4,450 acres Fall River Reservoir (46 I10), 2,500 acres Kingman SFL (43 J1), 144 acres Marion Reservoir (32 H12), 6,160 acres, AIS Alert McPherson SFL (32 F8), 46 acres, AIS Alert Mined Land Wildlife Area (60 E9), 1,500 acres, Multiple Locations Montgomery SFL (59 G1), 105 acres Neosho SFL (59 C6), 92 acres Neosho Wildlife Area (60 A7), 800 acres Riverton - Empire Lake (60 H11), 800 acres Toronto Reservoir (46 G11), 2,800 acres Wilson SFL (47 H1), 110 acres Woodson SFL (46 G12), 180 acres

### **COMMUNITY FISHERIES ASSISTANCE PROGRAM**

The Kansas Department of Wildlife and Parks (KDWP) has continued the Community Fisheries Assistance Program (CFAP) for 2024. CFAP leases the fishing rights of approximately 13,000 acres of community lakes statewide.

Community cooperators will not charge anglers additional fees to fish from the shore or from a boat, even if permits have been required in the past. State fishing license requirements still apply, and activities other than fishing at these lakes may require additional permits. KDWP hopes removing cost barriers will allow more anglers to enjoy these fishing opportunities more often. When you see the CFAP logo at your local community lake, take a friend, head on in, and wet your lines!



Family Friendly Facility (FFF): While all Community Fisheries Assistance Program (CFAP) lakes are great places to go fishing, some offer extra amenities to support family fishing trips. At these locations, no alcohol is allowed, there are flush toilets, security patrols are conducted regularly, security lighting is in place, and there are easily accessible fishing spots. Any CFAP lake that provides these amenities is termed a "Family Friendly Facility" (FFF) and is indicated as such in the list of CFAP lakes.

# NO ADDITIONAL FISHING FEES are charged at the following community lakes:

#### **REGION 1 (WEST)**

Agra City Lake (5 E5), 7 acres, FFF Atwood Lake (2 E11), 31 acres Belleville - Rocky Pond (8 D7), 27 acres, FFF, Periodically Dry Beymer Sand Pits (38 E9), 18 acres Cimarron Grasslands Fishing Pits (49 H3), 15 acres Colby - Villa High Lake (14 B11), 2 acres Coldwater City Lake (53 F2), 250 acres Dodge City - Lake Charles (40 H8), 1 acre Dodge City - Mariah Hills Pond (40 H8), 2 acres Dodge City - High School Demon Lake (40 H8), 1.5 acres Ellis City Lake (17 I1), 30 acres, FFF Finney Co.- Wildwood Park (38 E12) 2 ponds, 10 acres each Graham Co. - Antelope Lake (16 B8), 80 acres Graham Co. – Trexler Lake (16 A10), 43 acres Great Bend - Stone Park Lake (30 I8), 50 acres Great Bend – Vets Park Lake (30 H8), 13 acres, FFF Hays – Vineyard Park Pond (17 J3), 0.5 acres Heston Interstate Park Pond (44 B9) Horse Thief Reservoir (40 C8), 450 acres Inman - County Park Pond (31 J5), 1 acre Jetmore City Lake (40 C9), 106 acres, Periodically Dry Jewell - Emerson Lake (7 G1), 10 acres La Crosse - Warren Stone Lake (29 E3), 30 acres, Periodically Dry Larned City Pond (41 A5), 2 acres Lenora City Lake (59 C1), 38 acres, Periodically Dry Liberal – Arkalon Recreation Area (51 H1), 5 acres Lincoln Co. - McReynolds Park (19 H2), River Access Logan City Lake (4 H12), 25 acres Moundridge Park Pond (44 A8), 2 acres Plainville Township Lake (17 D3), 144 acres Pratt County Lake (42 J9), 51 acres Salina – Indian Rock Pond (32 A7), 2 acres, Periodically Dry Salina - Lakewood Lake (20 J7), 6 acres, FFF Sherman – Smoky Gardens (13 D4), 11 acres, Periodically Dry St. Francis – Keller Lake (1 E3), 3 acres Syracuse - Sam's Pond (37 D3), 50 acres Ulysses City Lake (50, A8)

#### **REGION 2 (NORTHEAST)**

Alma City Lake (22 H8), 80 acres Atchison City Lake 23 - Warnock Lake (11 I5), 39 acres. FFF Atchison City Lakes 1-4, 6-9, 24 (11 H5), 51 acres Atchison Co. Lake (11 G2), 60 acres Baldwin - Spring Creek Lake (35 A6), 7 acres Blue Mound City Lake (48 A7), 19 acres Bonner Springs - North Park Lake (24 F8; B1 G4), 3 acres Carbondale - East Lake (23 J1), 265 acres Centralia City Lake (10 F8), 400 acres Coffey Co. Lake (35 J1), 5,090 acres, AIS Alert Douglas Co. - Lone Star Lake (23 J3), 195 acres Doniphan County - Troy 4-H Lake (11 E6), 5 acres Edgerton - Bridgewater Lake (36 A7), 2.5 acres Edgerton City Lake (36 A7), 5.2 acres Emporia - Jones Park Ponds (34 G8), 3 acres Emporia - Peter Pan Park Ponds (34 G8), 3 acres Fort Riley Ponds (21 G2) Gardner City Lake (24 I8; B3 I3), 100 acres, AIS Alert Garnett - Cedar Valley Res. (35 I4), 350 acres Garnett - Crystal Lake (35 I5), 25 acres, FFF Garnett City Lake North (35 H5), 55 acres, FFF Gridley City Lake (46 B12), 33 acres Herington - Fr. Padilla Pond (33 C1), 2 acres Herington City Lake - New (33 C1), 555 acres Herington City Lake - Old (33 C1), 367 acres Hiawatha City Lake (11 D2), 7 acres Holton - Elkhorn Lake (10 J12), 4 acres Holton - Prairie Lake (11 J1), 78 acres, FFF Horton - Little Lake (11 G2), 10 acres Horton - Mission Lake (11 F2), 125 acres Jackson Co. Banner Creek Reservoir (10 J12), 535 acres, FFF Jackson Heights High School Pond (10 I12), 1 acre Junction City - Bluffs (21 H2), 5 acres Junction City - Homer's Pond (21 H2), 5 acres Junction City Wetland Park and Riverwalk Ponds (21 H2), 9 acres Lansing City Lake (24 C8), 2 acres Lansing City Lake #2 - Bernard Park Pond (24 C8), 2 acres

Lawrence - Mary's Lake (23 H5), 6 acres, FFF Lawrence - Oregon Trail Park Pond (23 H4), 1.5 acres Lawrence - Pat Dawson Billings N&S Lakes (23 H4), 10 acres Lawrence - Sandra Shaw Pond (23 G5), 3 acres Leawood - Ironwoods Park Pond (24 I11; B4 H12), 1.5 acres Leawood - Tomahawk Parkway Lakes (24 H11; B4 E12), 5 acres Lebo City Lake (34 G11), 70 acres Lenexa - Lake Lenexa (24 G9: B3 C6), 30 acres, FFF Lenexa - Mize Blvd. Lake (24 H8; B3 D4), 5 acres Lenexa - Resurrection Pond (24 G10; B4 B9), 2 acres Lenexa - Rose's Pond (24 G10; B4 B8), 2 acres, FFF Linn Co. Critzer Res. (48 A8), 220 acres Linn Co. Strip Pits (48 B11), 1 acre Louisburg - Lewis/Young Park Lake (36 B10), 2 acres Louisburg City Lake (36 C11), 23 acres Manhattan - Jerry Dishman Lake (21 E4), 6 acres, FFF Marysville - Country Club Lake (9 D4), 10 acres Melvern - River Trail Area (35 E1) 0.6 miles Mound City Lake (48 A9), 148 acres Oak Lawn - Idlewild Pond (44 J10), 3 acres Ogden City Lake (21 F3), 24 acres Olathe - Blackbob Pk Pd (24 I10; B4 H8), 1 acre, FFF Olathe - Cedar Lake (24 I9; B3 I6), 56 acres Olathe - Frisco Lake (24 I9; B4 G7), 12 acres Olathe - Heatherstone Park Pond (24 H10; B4 F8), 1 acre Olathe - Lake Olathe (24 I9; B3 H5), 172 acres Olathe - Mahaffie Farmstead Pond (24 I9; B4 F7), 1 acre Olathe - Olathe E HS Pond (24 H10; B4 F8), 1 acre Olathe - Oregon Trail Pond (24 I9; B3 H5), 2 acres Olathe - Prairie Center Park Pond (24 I9; B3 G5), 5 acres, FFF Olathe - Prairie Center Pond (24 I8; B3 H4), 1 acre, FFF Olathe - Settler's Park Pond (24 H9; B3 E6), 1.5 acres Olathe - Stagecoach Park Ponds (24 I9; B4 F7), 5 acres Olathe - Waterworks Lakes (24 I9; B4 G7), 7 acres Olpe City Lake (34 J8), 90 acres Olpe Kids Pond (34 I8), 1 acre Osage City Lake (34 D12), 49 acres Osage Kids Fishing Pond (34 C12), 1 acre Osawatomie - Beaver Lake (36 D8), 3 acres Osawatomie City Lake (36 D8), 21 acres Overbrook City Lake (35 A2), 3 acres Overbrook Kids Pond (35 A2), 3 acres, FFF Overland Park - Amesbury Lake (24 I10; B4 G9), 3.65 acres Overland Park - Kingston Lake (24 I11; B4 I11), 8 acres Overland Park - Regency Park Lake (24 I11; B4 H11), 3 acres Overland Park - South Lake (24 G10; B4 B11), 5 acres, FFF Overland Park - Summercrest Lake (24 H10; B4 E11), 1.35 acres Overland Park - Wilderness Lake (24 I11; B4 I12), 3 acres Paola - Lake Miola (36 C9), 220 acres, FFF Parker City Lake (36 H8), 7 acres Pleasanton City Lake - East (36 J11), 127 acres Pleasanton City Lake - Old (36 J10), 11 acres Pleasanton City Lake - West (36 J10), 32 acres Pottawatomie Co. Cross Creek Lake (22 A9), 49 acres Richmond City Lake (35 G5), 21 acres Sabetha - Pony Creek Lake (10 B12), 171 acres Sabetha City Lake (10 C11), 100 acres Shawnee - Monticello Springs Lake (24 G9; B3 B5), 1.5 acres

Shawnee Co. - Lake Shawnee (23 G1; A2 G8), 416 acres, FFF. AIS Alert Shawnee Co. - Shawnee Jr. (23 G1; A2 G8), 2 acres, FFF Spring Hill - Woodland Ridge (36 A9), 2.5 acres Spring Hill City Lake (36 A9), 38 acres Topeka - Auburndale Park Stream (23 F1; A1 D5), 2 acres Topeka - Cedar Crest Pond (22 F12; A1 D4), 3 acres Topeka - Central Park Lake (23 G1: A1 E6). 3 acres Topeka - Clarion Park Pond (22 G12; A1 G4), 4 acres Topeka - Freedom Valley Lake (22 G1; A2 E7), 1 acre Topeka - Governor's Ponds West/East (22 F12; A1 D4), 1 acre Topeka - Horseshoe Bend Park Pond (23 H1; A1 H6), 1 acre Topeka - West Lake (22 F12; A1 D4), 6 acres, FFF Wamego City Lake (22 D7), 1 acre, FFF Waterville City Lake (9 F3), 9 acres Wyandotte Co. - Big 11 (24 E11; B2 D11), 3 acres, See local regs Wyandotte Co. - Park Pond (Bonner Lake) (24 E8; B1 E4), 7 acres, See local regulations **REGION 3 (SOUTHEAST)** Altamont - Idle Hour Lake East & West (59 G5), 34 acres Andale - Renwick USD 267 Pond (44 G7) Andover - Lake George (44 I12), 3 acres, FFF Anthony City Lake (55 H3), 116 acres, FFF, Periodically Dry Ark City - Knebler #1 (57 I1), 16 acres Ark City - Knebler #2 (57 I1), 5 acres Ark City - Veteran's Pond (57 I1), 16 acres Arma City Lake (48 J11), 1 acre, FFF Bartlett City Lake (59 I6), 19 acres Baxter Springs - Riverside Park Pond (60 I11) 1.3 acres Benton - Poling Park Lake (44 G12), 2 acres Bone Creek Res (48 I11), 540 acres, FFF Bourbon Co. - Cedar Creek Res (48 F10), 220 acres Bourbon Co. - Elm Creek Lake 48 G9), 106 acres Buhler City Pond (43 B5), 1 acre Chanute - Highland Park Pond (47 I3), 1 acre, FFF, See local regulations Chanute City Lake (Santa Fe Lake) (47 I3), 80 acres, FFF Cherryvale - Tanko (59 E3), 11 acres Clearwater - Chisholm Ridge Lakes (56 B8; C3 J2)), 5 acres Coffevville - LeClere Lake (59 I2), 7 acres Columbus - VFW Pond (60 G10), 2 acres Colwich City Lake (44 G8; C1 E1), 10 acres Council Grove City Lake (33 C5), 434 acres, AIS Alert Derby - High Park (56 A11; C4 H10), 4 acres, FFF Derby - Rainbow Valley (56 A11; C4 G10), 2 acres Derby - Stone Creek (56 A11; C4 F9), 2 acres Edna City Lake (59 I4), 11 acres El Dorado - East Park Pond (45 G2), 1 acre Emporia - Peter Pan Pond (34 G8), 3 acres Emporia State University - Kings Lake (34 G9), 10 acres Eureka City Lake (46 E7), 259 acres, FFF Fort Scott - Lake Fort Scott (48 G10), 350 acres Frontenac City Lake (60 B11), 5 acres FSCC Lakes (48 F11), 2 acres Ft. Scott - Gunn Park East (48 F11), 2 acres Ft. Scott - Gunn Park West (48 F11), 11 acres Ft. Scott - Rock Creek Lake (48 F10), 75 acres

Greenbush Community Lake (60, A8), 5 acres Harvey Co. - East Park Lake (44 C11), 254 acres, FFF Harvey Co. - West Park Lake (44 C7), 15 acres, FFF Harvey Co. Camp Hawk (44 D10), 2 acres, FFF Haysville - Dorner Park Lake (56 A10, C4 G7) 9 acres Haysville - Riggs Lake (56 A10; C3 G6), 1 acre, FFF Howard - Polk Daniels Lake (58 B8), 69 acres Humboldt - Franklin Street Park Pond (47 G4), 1.5 acres Hutchinson - Carey Park Pond (43 D4), 5 acres, FFF, AIS Alert Hutchinson - Carey Park Lagoon (43 D4), 1 acre, FFF, AIS Alert Hutchinson - Dillon Nature Center (43 C4), 3 acres, FFF Hutchinson - North Pond (43 C4), 2 acres Hutchinson - River Access Park (43 L3) River Access Hutchinson - State Fair - Lake Talbott (43 C4), 1 acre Iola - Cedarbrook Ponds (47 D4), 3 acres Kechi Lake (44 G10; C2 D9), 1 acre Kingman - Hoover Pond (43 J2), 1 acre, AIS Alert Madison City Lake (46 B9), 114 acres Marquette - Eisenhower Park Pond, (31, E5), 1 acre Marion - Central Park - (33, H1), 2 acres Marion County Lake (33 I1), 153 acres, FFF McPherson - Lakeside Park - (32, H7), 5 acres, FFF Moline New City Lake (58 C8), 185 acres Moline Old City Lake (South) (58 D7), 65 acres Mt. Hope - Woodland Park Pond (44 F7), 2 acres Mulberry Park Lake (48 J12), 3 acres Mulvane - Cedar Brook Pond (56 B11), 1 acre Neodesha City Pond (59 C1) 2 acres Newton - Sand Creek (44 C10), 20 acres Newton - Spring Lake Ponds (44 D10), 7 acres, North Newton - Sunfield Pond (44 C10), 2 acres, Park City - Chishom Pointe LK (44 G10; C2 D8), 3 acres, FFF Parsons - Tolen Creek Pd (59 D6), 5 acres, See local regulations Parsons - West Pond (59 D5), 1 acre, See local regulations Parsons City Lake (59 C5), 980 acres Pitsburg - University Lake (60 C11), 2 acres Pittsburg - Lakeside (60 C11), 4 acres

Pittsburg - Lincoln Park Lake (60 B11), 1 acre Pittsburg - Wilderness Park Ponds (60 B11), 3 acres Rose Hill School Street Pond (56 A12), 9 acres Sedan New City Lake (South) (58 G9), 70 acres Sedan Old City Lake (North) (58 G9), 55 acres Sedgwick - North and South Ponds (44 E9), 4 acres Sedgwick Co. - Lake Afton (44 J7), 258 acres, FFF, AIS Alert Severy City Lake (46 J9). 10 acres Sterling City Lake (43 A1), 10 acres, FFF Thayer City Lake (59 B3), 30 acres Thayer City Lake - New (59 B3), 45 acres Uniontown School Pond (48 E8), 2 acres Valley Center - Arrowhead Park Lake (44 G9: C1 B5), 5.4 acres Valley Center - McLaughlin Pond (44 G9; C1 B6), 3 acres Wellington - Hargis Creek Lake (56 F10), 65 acres Wellington City Lake (56 G8), 674 acres, FFF Wichita - Blackbird & Sunflower Ponds (SP1&SP2) (44 H8; C1 F2), 12 acres Wichita - Buffalo Park Lake (44 I8; C1 J3), 12 acres, FFF, **Under Renovation** Wichita - Chisholm Island Pond (44 H11; C2 G9), 5 acres, FFF Wichita - Chisholm North Lake (44 H11; C2 G9), 23 acres, FFF, AIS Alert Wichita - Cruiser Lake (44 H10; C2 G7), 35 acres, FFF Wichita - Dillon's Pond (44 I8; C1 J2), 2 acres, FFF Wichita - Emery Park Pond (44 J10; C4 D8), 7 acres, FFF Wichita - Harrison Park Pond (44 I11; C4 A10), 1 acre, FFF Wichita - KDOT East Lake (44 H10; C2 F7), 7 acres Wichita - KDOT West Lake (44 H10; C2 F7), 10 acres, AIS Alert Wichita - Sedgwick Co. Park Lakes (44 I9; C1 H4), 63 acres, **FFF, AIS Alert** Wichita - South Lake (56 A10; C3 F6), 17 acres, AIS Alert Wichita - Watson Park Lake (44 J10; C4 C7), 42 acres, FFF Windom City Lake (31 H4), 1 acre Winfield - Island Park Lake (57 F1), 7 acres Yates Center - South (Owl) (47 F1), 250 acres Yates Center City Lake (46 F12), 200 acres

# ADDITIONAL FISHING FEES ARE CHARGED at the following lakes:

#### **REGION 2 (NORTHEAST)**

Eskridge - Lake Wabunsee (22 J8), 214 acres, AIS Alert JO Co. - Antioch Ponds (24 G10; B2 I10)), 1 acre JO Co. - Heritage Park Lake (24 I10; B4 I8), 20 acres JO Co. - Kill Creek Lake & Ponds (24 H7; B3 F2), 30 acres JO Co. - Shawnee Mission Lake (24 G9; B4 B7), 121 acres JO Co. - Stoll Park Lake (24 H10; B4 E9), 2 acres Lebo Kids Pond (34 G12), 2 acres New Strawn City Lake (35 I1), 3 acres WY Co. - Pierson Park Lake (24 F10; B2 G9), 12 acres

Wyandotte County Lake (24 D9; B2 B7), 407 acres, AIS Alert

#### **REGION 3 (SOUTHEAST)**

Winfield City Lake (57 D2), 1,200 acres, AIS Alert

# **Aquatic Invasive Species (AIS)**







# Please Remember CLEAN • DRAIN • DRY Boats and Equipment

www.ksoutdoors.com

AIS Awareness Course ProtectKSWaters.org It is illegal to transport certain species in Kansas. Protect yourself and your natural resources.

Livewells and bilges must be drained and drain plugs removed from all vessels being removed from waters of the state before transport on a public highway.

Before leaving any body of water:

#### CLEAN

**Inspect** all equipment for anything attached (plants, animals, and mud) and **remove** anything that is found.

#### DRAIN

**Drain** all water from equipment (livewell, bilge, bait buckets) before using at a different location.

#### DRY

**Dry** all equipment for a minimum of 5 days before using again. If you need to use it sooner, **wash** with hot (140°) water.

Non-native species pose a serious threat to Kansas waters. If you find one of these species, do not release it back into the water. Contact the Emporia Research Office at (620) 342-0658 or your local KDWP office.

#### IT IS AGAINST STATE AND FEDERAL LAW TO RELEASE ANY EXOTIC SPECIES IN KANSAS WATERS.

### Zebra Mussel

• Zebra mussels are found in some Kansas lakes, impoundments and streams. An **AIS-Alert** listing throughout this publication identifies locations known to contain asian carp, white perch, and/or zebra mussels. Fish may not be transported live from these waters. A more complete listing of affected waters can be found in the current fishing regulations summary.



· They filter vast quantities of water,

which alters the entire food web within a waterbody. Although this filtering action may clear up the water in some instances, the clear water will often lead to algae blooms that are harmful to people. The clear water can also allow UV rays to damage fish eggs.

• They can reach high densities, causing problems to water intakes, docks, and boat motors. Nationwide expenditures to control zebra mussels in industrial plants alone are estimated at \$310 million per year.

• They have sharp shells that can cut the unprotected skin of humans or pets. Shoes or other protective clothing are recommended when wading in zebra mussel infested water.

• All aquatic users need to do their part to prevent the spread of zebra mussels to other waters in Kansas. Follow control recommendations and tell others how to prevent the spread of zebra mussels.



PIJAC • U.S. FISH & WILDLIFE SERVICE • NOAA'S SEA GRANT

www.Habitattitude.net

# White Perch



 White perch are found in some Kansas lakes, impoundments and streams. An AIS-Alert listing throughout this publication identifies locations known to contain asian carp, white perch, and/or zebra mussels. Fish may not be transported live from these waters. A more complete listing of affected waters can be found in the current fishing regulations summary.

• White perch have been associated with declines in both walleye and white bass populations.

- · They out-compete native fishes for food and space.
- They hybridize with white bass.

• KDWP has added white perch to the prohibited species list. The possession of live white perch is prohibited. Dead white perch may still be possessed or used as bait on the waters where they were taken.

• Spiny and soft dorsal fins are connected; both fins pop-up when spiny dorsal manually erected.

#### **Alternatives to Release**

- Contact a retailer for proper handling advice or for possible returns
- · Give/trade with another aquarist, pond owner, or water gardener
- Donate to a local aquarium society, school, or aquatic business
- Seal aquatic plants in plastic bags and dispose in the trash
- Contact a veterinarian or pet retailer for humane disposal guidance
  Know your state regulations regarding these alternatives

# **Aquatic Invasive Species (AIS)**

### **AIS WATERS**

Waters containing bighead carp, silver carp, rusty crayfish, white perch, and/or zebra mussels are classified as AIS designated waters. **Anglers fishing AIS** designated waters may not leave those waters with any live fish. AIS designated waters are listed below. New waters may be included whenever bighead carp, silver carp, white perch, rusty cravfish, and/or zebra mussels are discovered. AIS designated waters will be posted with the sign illustrated to the right.

ALLEN COUNTY Neosho R.

#### ATCHISON COUNTY

Brewery Cr. • Camp Cr. • Crocked Cr. • Deer Cr. • Independence Cr. • Little Stranger Cr. • Little Walnut Cr. • Missouri R. • Mooney Cr. • North Fork Stranger Cr. • Owl Cr. • Spring Cr. • Stranger Cr. • Walnut Cr. • Whiskey Cr.

#### **BROWN COUNTY**

Buttermilk Cr. • Euchre Cr. • Fox Cr. • Middle Fork Wolf R. • Mulberry Cr. • Noharts Cr. • North Fork Wolf R. • Pedee Cr. • Pony Cr. • Roys Cr. • South Fork Wolf R. • Spring Branch • Spring Cr. • Squaw Cr. • Terrapin Cr. • Walnut Cr. • Wolf R.

#### **BUTLER COUNTY**

El Dorado East Pk. Pd. • El Dorado Res. • Walnut R.

CHASE COUNTY

Chase SFL • Cottonwood R. • Panther Cr.

CHEROKEE COUNTY Neosho R.

CLAY COUNTY Milford Res.

CLOUD COUNTY Solomon R.

COFFEY COUNTY Coffey Co. Lake. • John Redmond

Res. • Lebo City Lake • Neosho R.• Wolf Creek

COWLEY COUNTY

Arkansas R. • Timber Cr. • Walnut R. • Winfield CL

#### DICKINSON COUNTY

Kansas R. • Smoky Hill R. • Solomon R.



#### and is classified as a designated Aquatic Invasive Species (AIS) water. It is illegal to possess or transport this species alive (KAR 115-18-10) or transport live fish, including baitfish, away from this waterbody (KAR 115-7-10)

CLEAN · DRAIN · DRY

Before Leaving: Inspect equipment and remove any visible mud, plants, or animals Oilspose of aquatic bait or plants in the trash or on dry ground Orain all water from equipment; livewells and bilges must be drained and drain plugs removed before transport (KAR 115-30-15) Before Recreating at Another Waterbody: Ory equipment for a minimum of 5 days or clean with 120 F water

FOR MORE INFORMATION VISIT ProtectKSWaters.org

#### DONIPHAN COUNTY

Browning Oxbow • Brush Cr. • Cedar Cr. • Charlie Cr. • Cold Ryan Branch • Coon Cr. • Fox Cr. • Halling Cr. • Independence Cr. • Jordan Cr. • Kenney Cr. • Mill Cr. • Mission Cr. • Missouri R. • Mosquito Cr. • Nelson Cr. • North Branch Independence Cr. • Pennell Cr. • Peters Cr. • Rittenhouse Branch • Rock Cr. • Smith Cr. • Springs Branch • Spring Cr. • Striker Branch • Squaw Cr. • Walnut Cr. • Wolf R.

#### DOUGLAS COUNTY

Captain Cr. • Chicken Cr. • Clinton Res. • Coal Cr. • Kansas R. • Little Wakarusa Cr. • Mud Cr. • Spring Cr. • Wakarusa R.• Washington Cr.

ELLIS COUNTY Smoky Hill R.

#### ELLSWORTH COUNTY

Kanopolis Res. • Smoky Hill R.

**FRANKLIN COUNTY** Marais des Cygnes R.

#### GEARY COUNTY

Geary SFL • Kansas R. • Lyons Cr. • Milford Res. • Republican R. • Smoky Hill R.

#### JEFFERSON COUNTY

Crooked Cr. • Dawson Cr. • Delaware R. Fall Cr. • Howard Cr. • Hulls Branch • Indian Cr. • Kansas R. • Mooney Cr. • Mud Cr. • Ninemile Cr. • Perry Res. • Plum Cr. • Prairie Cr. • Scatter Cr. • Walnut Cr.

#### JOHNSON COUNTY

Blue R. • Camp Branch • Captain Cr. • Clear Cr. • Camp Cr. • Cedar Cr. • Coffee Cr. • Coon Cr. • Gardner City Lake • Hillsdale Res. • Indian Cr. • Kansas R. • Kill Cr. • Little Cedar Cr. • Little Mill Cr. • Mill Cr. • Negro Cr. • Spoon Cr. • Tomahawk Cr. • Turkey Cr. • Wolf Creek

#### **KINGMAN COUNTY**

Cheney Res.• Kingman Hoover Pd.• North Fork Ninnescah R. • South Fork Ninnescah R.

#### LABETTE COUNTY Neosho R.

LEAVENWORTH COUNTY Branch Cr • Brush Cr. • Buckhorn Cr. • Buttermilk Cr. • Corral Cr. • Cow Cr. • Cramer Cr. • Dawson Cr. • Fall Cr. • Fivemile Cr. • Hog Cr. • Island Cr. • Jarbalo Cr. • Kansas R. • Kent Cr. • Little Kaw Cr. • Little Sandy Cr. • Little Snell Cr. • Little Stranger Cr. • Missouri R. • Mud Cr. • Murray Cr. • Ninemile Cr. • Plum Cr. • Pony Cr. • Prairie Cr. • Quarry Cr. • Salt Cr. • Sevenmile Cr. • Stranger Cr. • Threemile Cr. • Tonganoxie Cr. • Walnut Cr. • West Brush Cr. • Wolf Creek

#### LINCOLN COUNTY

Saline R. • Wilson Res.

#### LINN COUNTY Linn Valley Lakes-Main Lake • Marais

des Cygnes R. LYON COUNTY Cottonwood R. • John Redmond Res • Melvern Res. • Neosho R. • Lyon SFL

MARION COUNTY

Cottonwood R. • Marion Res.

MARSHALL COUNTY Clear Cr. • Manley Cr. • Pole Cr. • Tuttle Creek Res. • Tuttle Creek Res.-River Pd.

#### MCPHERSON COUNTY

Emerald Lake. • Smoky Hill R. • McPherson SFL

### MIAMI COUNTY

Hillsdale Res. • Bull Cr. • Marias des Cygnes R. • Dorsey Branch • Paola CL (Lake Miola) • South Wea Cr.

MITCHELL COUNTY Glen Elder Res. • Solomon R.

MORRIS COUNTY Canning Cr. • Council Grove CL • Council Grove Res. • Neosho R.

#### **NEMAHA COUNTY**

Burger Cr. • Clear Cr. • Deer Cr. • Fisher Cr. • Fourmile Cr. • Harris Cr. • Honey Cr. • Illinois Cr. • Manley Cr. • Negro Cr. • North Fork Wildcat Cr. • Pole Cr. • Rattlesnake Cr. • Rock Cr. • South Fork Big Nemaha R. • South Fork Wildcat Cr. • Tennessee Cr. • Turkey Cr. • Wildcat Cr. • Wolf Pen Cr.

#### NEOSHO COUNTY Neosho R.

#### OSAGE COUNTY

Marais des Cygnes R. • Melvern Res. • Melvern River and Rearing Ponds • Pomona Res. • Osage SFL • 110-Mile Cr.

### OSBORNE COUNTY

Glen Elder Res.

Saline R. • Solomon R.

#### POTTAWATOMIE COUNTY

Big Blue R. • Jeffery Energy Center Make-up Lake. • Jeffery Energy Center Auxiliary Lake. • Kansas R. • Tuttle Creek Res. • Tuttle Creek River Pd. • Willow Lake

#### RENO COUNTY

Cheney Res. • Hutchinson Carey Park Pd. • Hutchinson Carey Park Lagoon

#### **RILEY COUNTY**

Big Blue R. • Kansas R. • Tuttle Creek Res. • Tuttle Creek River Pd. • Willow Lake

RUSH COUNTY Smoky Hill R.

#### RUSSELL COUNTY Saline R. • Smoky Hill R. • Wilson

Res.

SALINE COUNTY

Saline R. • Smoky Hill R. • Solomon R.

#### SEDGWICK COUNTY

Arkansas R. • Big Slough • Cheney Res. • Chisholm North Lake • Clearwater Cr. • Emerald Bay • Lake Afton • Ninnescah R. • North Fork Ninnescah R. • South Fork Ninnescah R. • Sedgwick Co. Park Lakes • Spirit/Boeing Employee Assoc. Lake. • Wichita-South Lake • MS Mitch Mitchell Floodway • Wichita-West KDOT

#### SHAWNEE COUNTY

Deer Cr. • Kansas R. • Lake Shawnee • Shunganunga Cr.

#### SUMNER COUNTY

Arkansas R. • Chikaskia R. • East Prairie Cr. • Ninnescah R. • Prairie Cr. • Wellington CL

#### TREGO COUNTY

Cedar Bluff Res. • Smoky Hill R.

#### WABAUNSEE COUNTY

East Branch of Mill Cr. • Kansas R. • Lake Wabaunsee • Mill Cr. • South Branch Mill Cr.

#### WOODSON COUNTY Neosho R.

#### WYANDOTTE COUNTY

Betts Cr. • Brenner Heights Cr. • Conner Cr. • Eddy Cr. • Honey Cr. • Island Cr. • Jersey Cr. • Kansas R. • Little Turkey Cr. • Marshall Cr. • Mattoon Cr. • Mill Cr. • Missouri R. • Munice Cr. • Nearman Cr. • Piper Cr. • Turkey Cr. • West Mission Cr. • Wolf Creek • Wyandotte Co. Lake.

# **Fishing Resources**

### Go Outdoors Kansas Mobile App



Now you can purchase and store your Kansas hunting and fishing licenses from any mobile device!

Available for Android and GoOutdoorsKS Apple/iOS devices. See device app store for details.

## **Interactive Mapping**



Check out the most up-to-date version of the Fishing Atlas maps. Access searchable maps highlighting

Kansas' public fishing access locations from ksoutdoors.com. Click on individual tracts and points to display location information, zoom to areas by city or county name, and choose from various base map options.

### **Online Atlas**



Download an electronic version of the Kansas Fishing Atlas at ksoutdoors.com.

### **Printed Atlas**



Printed copies of the Kansas Fishing Atlas are available at most license vendors. See ksoutdoors.com to find a vendor nearest you.

# **Enroll Your Land**



Earn extra dollars from your farm/ranch with the Walkin Fishing Access (WIFA) program and the Walk-In Hunting Access (WIHA) program. Wildlife and Parks will be leasing ponds and river/creek access for anglers. Wildlife and Parks will also be leasing CRP, standing cover crop, milo stubble, field borders, and river/creek habitat for this coming fall hunting season and next spring's turkey hunting season.

# Highlights of the program:

- KDWP pays you to allow hunting or fishing access on your land.
- KDWP will post signs to inform users of property boundaries.
- KDWP natural resource officers periodically patrol the land.
- Access by foot only. No vehicles allowed.
- State law limits normal liability.
- An atlas is printed showing all properties enrolled.

### WIFA/WIHA Application

I am interested in enrolling my property in the WIFA/WIHA programs. Send me more information

Name:

Address: \_\_\_\_\_

City: \_\_\_\_\_ Day Phone:

Evening Phone: \_\_\_\_\_

Property is located in:

(County)

Send to: Attn: FISH & WILDLIFE **KDWP** 512 SE 25th Ave. Pratt, KS 67124

### **Game Wardens**

Anyone who finds evidence of wildlife crime while afield should contact their local game warden. Details of the crime and any other information, such as license tag numbers, dates, and times, should be noted. Local game wardens can be contacted through county sheriffs' offices, by phoning the KDWP's Operation Game Thief, 1-877-426-3843, or by phoning one of the numbers listed below, for the county in which the crime was witnessed.

Please do not use these numbers for general information calls. General information may be obtained from ksoutdoors.com, by phoning the department's Public Affairs Section at (620) 672-5911 or by calling the local offices listed in this publication.

If you're an active outdoorsman or woman, or just concerned about conservation in your area, get to know your local game warden. They protect the resource in your area. The following list of game warden numbers and the counties for which they are responsible are provided to help concerned citizens curb wildlife crime in Kansas:

County	Officer Phone	County	Officer Phone	County	Officer Phone
Allen	(620) 212-0183	Greenwood	(620) 431-8775	Osborne	(785) 243-0553
Anderson	(785) 221-2694	Hamilton	(620) 282-7009	Ottawa	(785) 230-7148
Atchison	(785) 230-8466	Harper	(620) 770-6083	Pawnee	(620) 770-9564
Barber	(620) 770-9035	Harvey	(316) 215-2119	Phillips	(785) 342-7311
Barton	(620) 770-6083	Haskell	(620) 388-7790	Pottawatomie	(785) 256-3603
Bourbon	(620) 432-5058	Hodgeman	(620) 450-7194	Pratt	(620) 770-9035
Brown	(785) 256-1206	Jackson	(785) 256-3619	Rawlins	(785) 260-1149
Butler	(316) 215-2123	Jefferson (E 1/2)	(620) 450-7185	Reno	(316) 215-2124
Chase	(620) 340-5968	Jefferson (W 1/2)	(785) 256-3619	Republic	(620) 770-9085
Chautauqua	(620) 388-7643	Jewell	(785) 250-7028	Rice (N 1/2)	(785) 342-7276
Cherokee	(620) 431-8834	Johnson	(785) 250-8129	Rice (S ½)	(316) 215-2124
Cheyenne	(785) 342-7382	Kearny	(620) 282-7009	Riley	(785) 256-3614
Clark	(620) 262-7019	Kingman	(620) 770-6083	Rooks	(785) 342-7265
Clay	(785) 230-7148	Kiowa	(620) 727-4822	Rush	(620) 770-6083
Cloud	(620) 770-9085	Labette	(620) 875-2275	Russell	(620) 770-6148
Coffey	(785) 207-3151	Lane	(620) 770-6218	Saline	(785) 452-0478
Comanche	(620) 727-4822	Leavenworth	(785) 256-1204	Scott	(785) 230-5593
Cowley	(620) 229-3104	Lincoln	(785) 342-7276	Sedgwick	(316) 215-2119
Crawford (N 1/2)	(620) 432-5058	Linn	(785) 230-3567	Seward	(620) 262-7019
Crawford (S 1/2)	(620) 431-8834	Logan	(785) 230-5593	Shawnee	(785) 230-4434
Decatur	(785) 230-5960	Lyon	(620) 431-9873	Sheridan	(785) 230-5960
Dickinson	(785) 452-0478	Marion	(620) 242-4122	Sherman	(785) 342-7382
Doniphan	(785) 230-8466	Marshall	(785) 256-1207	Smith	(785) 250-7028
Douglas	(785) 230-2148	McPherson	(620) 242-4122	Stafford	(620) 770-9564
Edwards	(620) 770-9564	Meade	(620) 262-7019	Stanton	(620) 388-2951
Elk	(620) 388-7643	Miami	(913) 205-2155	Stevens	(620) 388-2951
Ellis	(620) 770-6148	Mitchell	(785) 243-0553	Sumner	(620) 326-1866
Ellsworth	(785) 342-7276	Montgomery	(620) 432-5057	Thomas	(785) 260-1149
Finney	(620) 388-7790	Morris	(620) 340-5968	Trego	(785) 483-0504
Ford	(620) 450-7194	Morton	(620) 388-2951	Wabaunsee	(785) 230-4434
Franklin	(785) 221-2694	Nemaha (N ½)	(785) 256-1206	Wallace	(785) 342-7382
Geary	(785) 338-0096	Nemaha (S ½)	(785) 256-1199	Washington	(785) 256-1207
Gove	(785) 483-0504	Neosho (N ½)	(620) 212-0183	Wichita	(785) 230-5593
Graham	(785) 342-7265	Neosho (S 1/2)	(620) 875-2275	Wilson	(620) 875-1976
Grant	(620) 388-2951	Ness	(620) 770-6218	Woodson	(620) 875-1976
Gray	(620) 450-7194	Norton	(785) 342-7311	Wyandotte	(785) 256-1204
Greeley	(620) 282-7009	Osage	(620) 450-7264		

### Area Information Contacts

(785) 546-2565

(785) 273-6740 (785) 753-4971

(913) 352-8941

(620) 873-2572

(620) 873-2372 (785) 238-3014 (620) 231-3173 (785) 246-3449

(785) 828-4933 (785) 877-2953

(620) 276-8886

(620) 672-5911

(620) 872-2061

(785) 539-7941

(785) 425-6775

(785) 658-2465

#### Kansas Department of Wildlife and Parks

Office of the Secretary	(785) 296-2281
Pratt Operations Office	(620) 672-5911
Region 1 Office	(785) 628-8614
Region 2 Office	(785) 273-6740
Region 3 Office	(316) 683-8069
Chanute District Office	(620) 431-0380
Dodge City District Office	(620) 227-8609
Garden City District Office	(620) 276-8886
Kansas City District Office	(913) 422-1314
Emporia Research Office	(620) 342-0658

#### Area & State Park Offices

Cedar Bluff	(785) 726-3212
Cheney	(316) 542-3664
Cheyenne Bottoms	(620) 793-7730
Clinton	(785) 842-8562
Council Grove	(620) 767-5900
Crawford	(620) 362-3671
Cross Timbers	(620)637-2213
Eisenhower	(785) 528-4102
El Dorado	(316) 321-7180
Elk City	(620) 331-6295
Fall River	(620) 637-2213
Glen Elder	(785) 545-3345
Hillsdale	(913) 594-3600

Kanopolis Kaw River Lovewell Marais des Cygnes Meade Milford Mined Land Perry Pomona Prairie Dog/Norton Sandsage Wildlife Area Pratt Sandhills Scott Tuttle Creek Webster Wilson

This agency receives Federal financial assistance from the U.S. Fish and Wildlife Service. Under Title VI of the 1964 Civil Rights Act, Section 504 of the Rehabilitation Act of 1973, Title II of the Americans with Disabilities Act of 1990, the Age Discrimination Act of 1975, and Title IX of the Education Amendments of 1972. The U.S. Department of the Interior prohibits discrimination on the basis of race, color, national origin, age, sex, or disability. If you believe that you have been discriminated against in any facility, program, or activity, or if you need more information, please write to: Office of Diversity, Inclusion, and Civil Rights U.S. Department of the Interior 1849 C Street, NW Washington, D.C. 20240 01/24

Fuular whunte Areas	Federal	Wild	life /	Areas
---------------------	---------	------	--------	-------

Cimarron Grasslands	(620) 697-4621
Flint Hills NWR	(620) 392-5553
Marais des Cygnes NWR	(913) 352-8956
Quivira NWR	(620) 486-2393
Kirwin NWR	(785) 543-6673
Ft Riley	(785) 239-6211

#### Corps of Engineers

Big Hill Reservoir Clinton Reservoir Council Grove Reservoir El Dorado Reservoir Elk City Reservoir Fall River Reservoir Hillsdale Reservoir John Redmond Reservoir Kanopolis Reservoir Marion Reservoir Melvern Reservoir Milford Reservoir Perry Reservoir	(620) 336-2741 (785) 843-7665 (620) 767-5195 (316) 321-9974 (620) 336-2741 (620) 658-4445 (913) 783-4366 (620) 364-8614 (785) 546-2294 (620) 382-2101 (785) 549-3318 (785) 238-5714 (785) 597-5144
Perry Reservoir Pomona Reservoir Toronto Reservoir Tuttle Creek Reservoir Wilson Reservoir	
	(,



12	24 WYANDOTTE	36 Jan	BOURBON	erawford cherefice
cre 1	ALL AND AL			
VICHISON VIC	JETTERSON	FRANKLIN 35		WILSON MON COMERY
BROON		Na Car	NOSCICOM	WILSON
10 10	ATOMIE JACKSON	34	JREENWAG	анк 58 Сначт&ериа
ILLAR NO	RILEA POTTAN	MORREY 33	45 BUTLER	57 cowley
ac Bwashires	CLAY	INE 32 MARIO	HARVIN HARVIN	56 sunner
REPUT		SAD		
MELL 7	MITCHELL 19	ISWORTH	REN0	KINGMAN 55 HARJER
9	т. <b>18</b> . т.	ana	OKD 0KD	54 BARBER
HIIWS	OSBORNE RUSSELL	BAR	STAFFORD 42	BAR
Saltzina Saltzina	ROOKS 77 ELLS	29	PAWNEE	KIOWA 53 COMANCHE
NORTON <b>4</b>	craham 16	<b>28</b> •	Hobceman 40	52 CLARK
DECATUR 3	SHERDAN •	27 LANE	FINEY 39 GRAY	tt 31 Meane
2	THÔNAS 4	scort		HASKF
B RAW	тно. <b>14</b>	WICHITA 26	KEARNY 38	GRANT 50 STEVENS
CHEYENNE	sherman 13 Wallace	25 GREELEY	нлицеои 37	stanton 49



